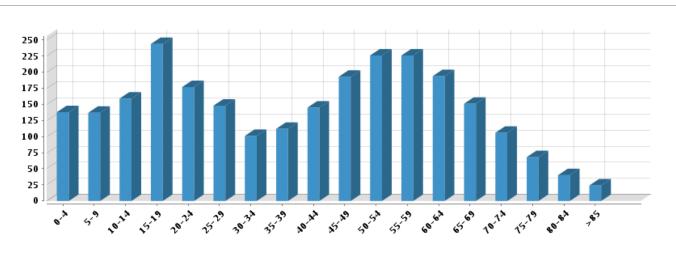
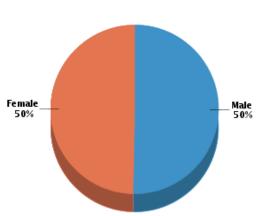
# 523 S Sherman St, Byers, CO 80103-8313, Arapahoe County

Demographics			Based on ZIP Code: 80103	
Population				
Summary		Household		
Estimated Population:	2,589	Number of Households:	951	
Population Growth (since 2010):	5.3%	Household Size (ppl):	3	
Population Density (ppl / mile):	9	Households w/ Children:	220	
Median Age:	42.72			

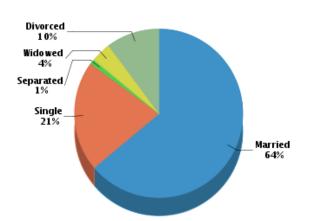




Gender



Marital Status



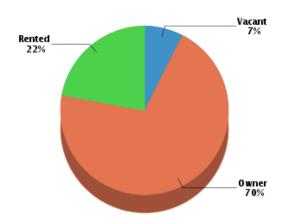
<u>Housing</u> Summary		Stability	
Median Home Sale Price: Median Year Built:	\$295,000 1978		Data not available

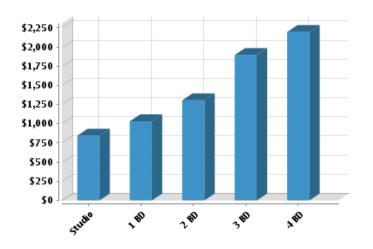
#### Courtesy of Guinivere Stevenson, REcolorado

The data within this report is compiled by CoreLogic from public and private sources. The data is deemed reliable, but is not guaranteed. The accuracy of the data contained herein can be independently verified by the recipient of this report with the applicable county or municipality.

# Neighborhood Profile Generated on 12/13/2019

Page 1 of 3

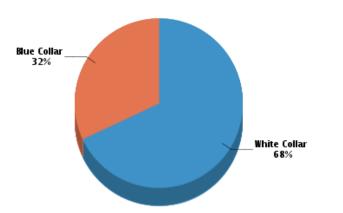




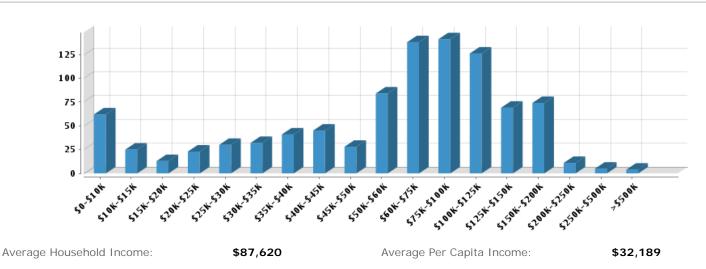
#### <u>Quality of Life</u> Workers by Industry

Agricultural, Forestry, Fishing:	12
Construction:	20
Transportation and Communications:	1
Wholesale Trade:	2
Retail Trade:	30
Finance, Insurance and Real Estate:	16
Services:	24
Public Administration:	165
Unclassified:	1





#### Household Income

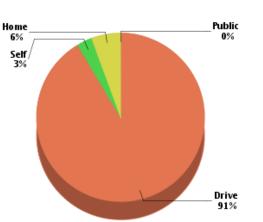


# Courtesy of Guinivere Stevenson, REcolorado

The data within this report is compiled by CoreLogic from public and private sources. The data is deemed reliable, but is not guaranteed. The accuracy of the data contained herein can be independently verified by the recipient of this report with the applicable county or municipality.

# Neighborhood Profile Generated on 12/13/2019

Page 2 of 3



Weather	
January High Temp (avg °F):	40.2
January Low Temp (avg °F):	12
July High Temp (avg °F):	89
July Low Temp (avg °F):	57.2

15.34

**Education** Educational Climate Index (1)



# Highest Level Attained

Annual Precipitation (inches):

Less than 9th grade:	62
Some High School:	69
High School Graduate:	718
Some College:	435
Associate Degree:	125
Bachelor's Degree:	228
Graduate Degree:	97

This measure of socioeconomic status helps identify ZIP codes with the best conditions for quality schools. It is based on the U.S. Census Bureau's Socioeconomic Status (SES) measure with weights adjusted to more strongly reflect the educational aspect of social status (education 2:1 to income & occupation). Factors in this measure are income, educational achievement and occupation of persons within the ZIP code. Since this measure is based on the population of an entire ZIP code, it may not reflect the nature of an individual school.
Powered by Onboard Informatics. Information is deemed reliable but not guaranteed. Copyright © 2014 Onboard Informatics. All rights reserved.

# Courtesy of Guinivere Stevenson, REcolorado

The data within this report is compiled by CoreLogic from public and private sources. The data is deemed reliable, but is not guaranteed. The accuracy of the data contained herein can be independently verified by the recipient of this report with the applicable county or municipality.

**Neighborhood Profile** Generated on 12/13/2019

Page 3 of 3